

Themed Section: Engineering and Technology

Real-World Applications of Cluster Based Wireless Sensor Networks and Data Aggregation

Arjulata Naukarkar¹, Prof. Gurudev Savarkar²

¹M. Tech Student, Department of Computer Science and Engineering, V. M. Institute of Engineering and Technology, Nagpur, Maharashtra, India

²Assistant Professor, Department of Computer Science and Engineering, V. M. Institute of Engineering and Technology, Nagpur, Maharashtra, India

ABSTRACT

Wireless sensors and wireless sensor networks have come up to the bleeding edge of mainstream researchers naturally. Clustering is a prospering topology control approach, which can extend the lifetime and raise versatility for wireless sensor networks. The most very much enjoyed basis for distributed clustering approach is to pick cluster heads with more remaining energy and to turn them periodically. Sensors at substantial activity areas quickly exhaust their energy assets and bite the dust ahead of time, deserting the system to fall. The utilization of these sensors and the probability of sorting out them into networks have found numerous exploration issues and have featured imaginative approaches to adapt to specific issues. In this paper, the impression of distributed clustering component has been expounded exquisitely and diverse regions where such distributed clustering strategy could be put to use in rising real world wireless sensor arrange applications have been assembled and talked about.

Keywords: Wireless Sensor Network, Sensor Node, Distributed Clustering, Energy Utilization, Real World Applications

I. INTRODUCTION

Wireless sensor organize (WSN) is an accumulation of huge number of little, low-power and minimal effort electronic gadgets called as the sensor nodes. Every sensor node comprises of four key squares: detecting, preparing, power and correspondence unit and they are responsible for detecting, handling and wireless correspondence (figure 1). These sensor nodes unite the pertinent information from the earth and after that forward the totalled assembled information to the base station (BS). Since WSNs has various focal like self-association, framework points adaptation to non-critical failure and area, they have a broad assortment of potential applications like fringe security and observation, natural checking and estimating, untamed life creature assurance and home robotization, supervision fiasco and control. Considering that sensor nodes are regularly conveyed in remote areas, it is unfeasible to energize their batteries.

In this way, approaches to make utilization of the constrained energy asset shrewdly to broaden the lifetime [1-4] of sensor networks is an exceptionally requesting research worry for these sensor networks. Clustering is a proficient topology control approach [13], which can broaden the lifetime and raise the adaptability of these sensor networks. The very much enjoyed standard for clustering strategy [5] is to choose a cluster head (CH) with higher remaining energy and to turn them intermittently. Distributed clustering is one in which, there is no settled focal CH and this continues moving from node to node based on some pre-doled out parameters, for example remaining energy. In the event that a brought

together engineering is utilized as a part of a WSN and when the focal node falls flat, the whole system will crumple and henceforth there is no assurance for the dependability.

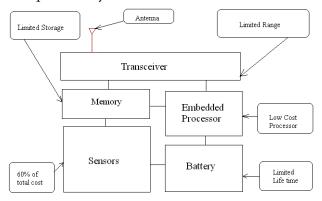


Figure 1. Components of a Wireless Sensor Node

Henceforth, the unwavering quality of a WSN can be upgraded by utilizing distributed design [6, 7, 8]. Distributed design is utilized as a part of WSNs for some unequivocal reasons like sensor nodes inclined to disappointment, enhanced gathering of information and give reinforcement if there should be an occurrence of breakdown of the focal node. Additionally, nodes detecting and sending [11] the repetitive data can be diminished. Since there in no brought together body to apportion the assets, they ought to be fit for self-association.

The developing enthusiasm for wireless sensor networks can be rapidly seen just by pondering what they essentially are: an extensive number of little detecting self-controlled nodes which gather data or recognize uncommon occasions and impart in a wireless way, with the end goal of giving their handled information to a base station [10]. Detecting, preparing and correspondence are three key fundamentals whose blend in one modest gadget offers ascend to countless applications. The advances in Micro Electro-Mechanical Systems (MEMS) are nearing enough towards networks of little distributed sensors and actuators. Conceivable real world applications of sensor networks are of consideration regarding the most different fields. Ecological observing, fighting, reconnaissance, small scale medical procedure, and agribusiness are just a couple of cases. Since natural surroundings checking is fairly touchy to human nearness, the abuse of a sensor organize gives a non-invasive approach and a remarkable level of granularity in information obtaining [9].

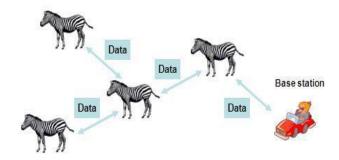


Figure 2. Wireless Sensor Organize Application in Zebranet

In Zebranet Project (figure 2), a dynamic sensor organize has been molded by joining uncommon collars outfitted with a low-control GPS system to the necks of zebras to watch their moves and conduct. Since the system is proposed to work in a foundation free condition, shared swaps of data are utilized to make excess databases with the goal that analysts just need to meet a couple of zebras keeping in mind the end goal to gather the information. Sensor networks can likewise be utilized to watch and concentrate regular marvels which characteristically dishearten human nearness like storms and woods fires. Wireless Vineyard is a great case of utilizing universal figuring for agrarian checking. In this application, the system is foreseen to gather and translate the information, as well as to utilize such information to settle on choices went for distinguishing the nearness of parasites and empowering the utilization of the proper class of bug spray. Information accumulation depends information donkeys, little gadgets completed by individuals or pooches that speak with the nodes and gather the information. In this undertaking, the focus is moved from solid data gathering to dynamic basic leadership based on the gained information. Therapeutic research and social insurance can really profit by sensor networks: imperative sign checking and mischance acknowledgment are the most conventional applications [20].

A vital issue is the care of the elderly, particularly on the off chance that they are influenced by psychological turn down: a system of sensors and actuators may screen them and even help them in their everyday plan. Brilliant machines could enable them to systematize their lives by helping them to remember their suppers and meds. Sensors can be utilized to catch some essential signs from patients in real-time and hand-off the information to handheld PCs conveyed by the medicinal faculty and wearable sensor nodes can stock up quiet information, for example, recognizable proof, history, and further medications. An appealing application to structural designing is Smart Buildings: wireless sensor and actuator networks joined inside structures could permit distributed checking and control, socializing living conditions and lessening the energy utilization, for instance by controlling temperature and wind current. Every one of these applications require sensor connect with longer lifetime, which can be accomplished by the utilization of distributed clustering. This paper gives a significant thought over the work of distributed clustering component in an assortment of real world applications.

II. IMPLEMENTATION IN REAL WORLD APPLICATIONS

Despite the fact that the quantity of usage of wireless sensors is colossal, there are some odd applications of distributed clustering components which could be ordered under: military applications, environmental observing, benefit making or human driven applications and in mechanical technology.

A. Military and Surveillance Applications

Military applications (figure 3) are personally identified with the impression of wireless sensor networks. Truth be told, it is difficult to state without a doubt whether bits were produced as a result of

military and air protection needs or whether they were designed self-sufficiently and were along these lines connected to armed force administrations. With respect to applications [14], the territory of consideration degrees from data accumulation, by and large, to adversary following or war zone observation. For instance, mines might be viewed as perilous and old later on and might be supplanted by a huge number of withdrew bits that will identify an interruption of unwelcoming units. At that point, the shirking of interruption will be the appropriate response of the barrier system. One case venture is "A line in the Sand" and alludes to the sending of a few nodes which are talented for distinguishing metallic items. The possible target was the following and order of moving items with significant metallic substance and particularly the following of vehicles and weapon-conveying fighters. Different regular citizens were disregarded by the system. The intention is to facilitate some of this class of sensors to continue detecting the track of a favored moving item limiting any data holes about the track that could happen.

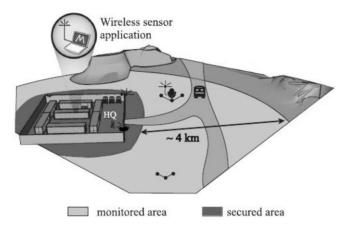


Figure 3. Border Securing Utilizing Wireless Sensor Organize

Peacetime applications of wireless sensor networks, for example, country security, property assurance and reconnaissance, outskirt watch, and so forth are the exercises that conceivably in future sensors networks will go up against. Since the wireless sensor nodes are sent in remote territories, entire system breakdown when a few or huge numbers of the sensor nodes kick

the bucket. Consequently, by effectively clustering these nodes utilizing distributed clustering component the potential applications of wireless sensor arrange in military applications could be improved.

B. Natural Checking Applications

The ability of a wireless sensor node to detect temperature, light, air streams and indoor air contamination can be utilized as a part of indoor and outside natural checking [12, 17, 18] applications (figure 4). Think about a previous case: A noteworthy wastage of energy happens through superfluous warming or cooling of structures. Bits (sensor nodes) can help in utilizing radiators, fans and other significant gear at a down to earth and financial path, prompting a more beneficial condition and unrivaled level of solace for inhabitants. Other indoor applications can be reducing of flame and seismic tremor harms. Fire and smoke location is something all inclusive these days in structures and in many nations it is forced by applicable controls. The subsistence additionally, of light-signals showing exits is, generally, obligatory in huge structures. Be that as it may, these two systems don't help if there should be an occurrence of a fire. The setting up of sensor networks in structures can prompt the joining of these two systems. In this way, the responsibility of a sensor organize is to coordinate the caught occupants through the most secure way and spare their lives. Sensor networks may likewise be steady after a seismic tremor. Notwithstanding systems like the ones portrayed above for flames, structural designing exploration has demonstrated that the examination of structures based on vibrations is achievable. Based on this examination, the fuse of wireless sensors inside concrete squares amid development or their expansion to auxiliary units bodes well. The chronicle of vibrations for the duration of the life of a building can work as the character of the building. The examination of a working after a tremor by the utilization of this plan won't be constrained to assessment of breaks and harms, yet will be joined by real insights. Calculation of normal and most extreme estimations of vibrations perhaps done by each bit, so the assessment should be possible sooner and the assurance for any repairs can be more exact.

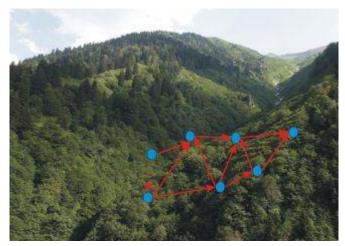


Figure 4. Wireless Sensor Nodes Sent In Remote Bumpy Regions to Screen Ecological Conditions

Outside checking (figure 4) is another enormous territory for applications of sensors networks. A standout amongst the most delegate cases is the organization of sensor nodes on Great Duck Island (GDI). This sensor organize was utilized for territory checking. The sensor nodes that were utilized could detect temperature, barometric weight and dampness. What's more, inactive infrared sensors photograph resistors were utilized. The arrangement was to screen the regular habitat of a winged creature and its exercises as indicated by climatic changes. Therefore, a few bits were introduced inside winged creatures' tunnels, to spot out the flying creature's essence, while the rest were sent in the neighboring zones. Information are totalled by the utilization of sensor nodes and are gone through to a door. The capacity of the door is to transmit information utilizing a more elevated amount system to a neighbourhood base station. The database is reachable through the web and is recreated to another remote area for security. This application gives a case to checking utilizing a heterogeneous multi-level sensor organize. The nodes that have been utilized all through these examinations are not measure

improved and they control acoustic signs. Either in indoor or outside applications, the harmed sensor nodes are just difficult to be supplanted. For the most part in open air applications, these sensor nodes are sent in sloping regions to screen temperature or precipitation utilizing a helicopter. Once conveyed, these sensor nodes sort out themselves in to clusters and the cluster heads send the collected information to the base station. At the point when lion's share of the sensor nodes kick the bucket because of long separation correspondence, the system stops working totally. One technique to draw out the system lifetime of these sensor nodes is by clustering the wireless sensor organize by distributive component.

C. Application in Logistics and Transportation

Administration of important resources like hardware, apparatus, and distinctive kinds of stock or items can be a difficulty [15]. The inconvenience is profoundly distributed. these organizations amplify everywhere throughout the world. A talented method to accomplish resource following and adapt to this issue is accepted to be with the utilization of wireless sensor networks. The use of wireless sensors in oil bunks and substance distribution centers alludes to stockrooms and capacity supervision of barrels. The idea is that bits connected to barrels will have the capacity to find nearby questions (different barrels), identifying their substance and alarming if there should be an occurrence of unseemliness with their own, maturing impacts of the walled in area and so forth. This will upgrade the prosperity certification the item prominence. Following of Lorries (figure 5) and following of parameters in regards to brought products is plausible through bits and the GPS system. So telemetry and wireless detecting can be joined to fabricate keen articles.



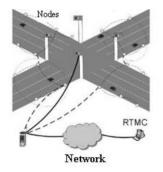


Figure 5. Application of sensor arrange in transportation

Different ventures are likewise intrigued in wireless sensors. For instance, Intel examine sent a system of this compose to watch the required states of semiconductor manufacture types of gear. Bits for this situation are committed to detect the vibrations. All the more particularly, the arrangement is to make reasonable the location of flawed parts which require patch up or changing, by breaking down their vibration. Another modern contextual investigation was done by Helsinki University of Technology, which manages the utilization of bits to the movement of paper generation. The sensors are settled into the rolls utilized as a part of the paper drying stage. The part of the bits is to figure temperature keeping in mind the end goal to deal with the warming rolls. The joining of a bit to a piece of the hardware that fire fighters wear, not just makes the administration of flame smothering simpler and more successful yet can likewise go about as an extra wellbeing measure by edifying the correct area of every fire fighter. If there should arise an occurrence of a mishap, the save teams can act all the more effectively. Conveyance and dissemination systems are an additional territory of use for wireless sensors. In every one of these applications, the drawn out lifetime can be accomplished by incorporating the distributed clustering component to these real world applications.

D. Social Insurance Applications

Wellbeing science and the social insurance system can likewise benefit from the utilization of wireless sensors. Applications in this classification incorporate telemonitoring human physiological information remotely, following and observing of specialists and patients inside a healing facility, tranquilize head in clinics, and so forth. In Smart Sensors [16], retina prosthesis chip comprising of 100 small scale sensors are constructed and settled inside human eye. This enables patients with confined vision to see at a satisfactory level. Subjective clutters. which potentially prompt Alzheimer's, can be observed and controlled at their beginning periods, with wireless sensors. The nodes can be utilized to follow late activities and in this way remind senior natives, bring up the individual's real conduct or recognize a sprouting issue. A comparable approach utilizes RFID labels to review persistent conduct and traditions by recording the recurrence with which they touch certain things. The application incorporates a show, which will help the parental figure extricate data about the incapacitated individual subtly and without offending them. Sensor bits can likewise be utilized as a part of request to take in the conduct of youthful youngsters.

For instance, breaking down kids exercises by checking sensors encased inside toys. Another pivotal therapeutic application alludes to human vision reclamation by retina prosthesis. Sensors embedded to human organs to help an errand and they require the capacity to discuss wirelessly with an outside PC system which does additionally preparing. Energy confinements don't enable this registering to be completed on-board the sensors. Some different comparable to applications incorporate Glucose level observing, Organ checking, Cancer indicators and General wellbeing checking. The outline implanting wireless biomedical sensors inside human body is promising, albeit numerous additional difficulties exist: the system must be sheltered and solid, require slightest support and energy-saddling from body warm. Different applications of wireless sensors to social insurance that have been anticipated incorporate following and observing specialists and patients or following medication hone inside doctor's facilities. Wireless correspondence is important to suit the requirement for criticism control, picture acknowledgment and certification. The correspondence demonstrate is deterministic and occasional, so TDMA spaces are joined in this application to fill the need of energy protection. Two gathering specialized techniques are explored: LEACH convention based cluster head choice and tree-based distributed clustering approaches.

E. Automated Applications

Automated applications officially actualized are the disclosure of level arrangements of scalar fields utilizing portable sensor networks and impersonation of the capacity of microscopic organisms for looking for and finding dissipative slope sources. The following of a light source is finished with a portion of the improved calculations. Moreover, a response to the scope issue by robots and bits is refined for thick estimations over a wide region. The joint effort of both static and portable networks is refined with the assistance of versatile robots, which investigate the earth and send bits that go about as signals. The reference points help the robots to portray the bearings. The versatile robots can execute as passages into wireless sensor networks. Cases of such undertakings are: supporting the energy assets of the wireless sensor organize uncertainly, keeping up and the equipment, recognizing arranging breakdown and suitable arrangement for availability in the midst of nodes. This approach tries to answer the issue of binding together a system that is separated in view of disengaged gatherings of sensor clusters. In every one of these cases robots are the essential parts of the sensor arrange. In the range amongst mechanical autonomy and therapeutic applications is the virtual console, which is a plan of wearable bits detecting quickening. connected to a glove, one for each finger and one at the wrist, which is equipped for acknowledgment. Applications could be a wireless mouse/console or a pointing gadget, hand movement and motion acknowledgment for the debilitated and

virtual melodic instruments. In every one of these strategies under the top of automated applications of wireless sensor networks, distributed clustering could be utilized to evade the sensor organize disappointment in basic time-based mechanical applications.

F. Avalanche Recognition Application

Avalanche recognition utilizes distributed sensor system for foreseeing the incident of the avalanches [19]. Predicting avalanches by methods for wireless sensor networks emerged out of an unquestionable requirement to moderate the harm caused by avalanches to human lives and to the railroad networks. A blend of strategies from earth sciences, flag preparing, distributed systems and adaptation to non-critical failure is utilized. One characteristic of these systems is that it joins a few distributed systems strategies to manage complexities of a distributed sensor organize condition where availability is poor and power spending plans are exceptionally obliged, while satisfying real-world necessities of security and assurance. By and large these techniques utilize an accumulation of economical single-hub strain checks coupled to modest nodes, each with a CPU, battery and extraordinary wireless transmitter square. These sensors make point estimations at different parts of a stone however define no exertion at estimating the relative movement between the stones. procedure is based on the clear perception that stone slides happen due to expanded strain in the stones. Subsequently, by estimating the source of the avalanche, one can visualize avalanches as effectively as though one would gauge the beginning relative development of rocks. Additionally, wireless sensor innovation can be utilized to give progress ahead of time of a looming avalanche catastrophe, encouraging migration and debacle administration. By and large distributed clustering calculations are utilized for successfully clustering the wireless sensor nodes in these bumpy territories.

G. Woods Fire Location Application

Timberland fires, likewise distinguished as rapidly spreading fires are fierce blazes happening in wild regions and make real harm regular and HR. Woodland fires wipes out backwoods, consume the framework and may bring about high human loss of life nearer to urban zones. Basic reasons for timberland fires incorporate lightning, human remissness and exposure of fuel to outrageous warmth and aridity. It is realized that in few cases fires are a piece of the woods ecosystem and they are critical to the life cycle of indigenous natural surroundings. Anyway as a rule, the ruin caused by flames to open security and normal assets is painful and untimely discovery and concealment of flames esteem pivotal. For instance, a woods fire began by a lightning strike in the Okanagan Mountain Park in the Province of British Columbia, Canada. The fire was spread by the beefy breeze and inside a couple of days it transformed into a firestorm. The fire authorized the departure of 45,000 occupants and wore out 239 homes. The greater part of the trees in the Okanagan Mountain Park were singed and the recreation center was bunged. The state of woodland fires is far more atrocious in the event that we take a gander at the national level. In the course of recent years there have been 4,387 and 52,943 woodland fires in Canada and the United States for consistently on a normal. Keeping a little part of these flames would record to noteworthy reserve funds in common and HR.

Aside from preventive measures, early revelation and concealment of flames is the best way to decrease the harm and setbacks. Systems for early location of woodland fires have volved over the previous decades based on sensor networks. Generally, woodland fires have been recognized utilizing fire post towers arranged at high focuses. A fire post tower houses a person whose responsibility is to search for flames utilizing extraordinary gadgets, for example, Osborne fire discoverer. Osborne fire discoverer is contained a topographic guide imprinted on a plate with a graduated edge. A pointer went for the fire chooses

the position and the bearing of the fire. Once the fire position is resolved, fire post alarms putting out fires group. Fire post towers are still being used in various nations around the globe. Instability of human perceptions notwithstanding the hard life conditions flame post faculty have prompted development of programmed video observation systems which utilizes CCD cameras and Infrared locators introduced on the highest point of towers. CCD cameras utilize picture sensors which encase a variety of light touchy capacitors or photodiodes. If there should be an occurrence of flame or smoke activity, the system alarms the neighbourhood fire divisions, inhabitants, and the businesses. The accuracy of these systems is to a great extent influenced by climate conditions, for example, mists, daylight reflection and smoke coming about because of modern exercises. Wireless sensor networks can conceivably offer a decent answer for issues of this kind. Late advances in WSN bolsters the confidence that they make a hopeful structure for working close real-time woods fire identification systems. As of now detecting modules can detect a decent variety of marvels including barometrical temperature, relative stickiness and smoke which are for the most part supportive for flame identification systems. Sensor nodes can work for quite a long time on a couple of batteries to supply steady checking amid the fire season. Additionally, current conventions make sensor nodes capable in sorting out themselves into a self-arranging system, along these lines destroying the overhead of manual system. Vast scale wireless sensor networks can be easily conveyed utilizing planes requiring little to no effort contrasted with the harms and whipping of properties caused by timberland fires. In such sort of extensive scale organizations, for legitimate cluster development and delayed battery utilization distributed clustering component can be utilized.

H. Wireless Sensor-Cloud Applications

Sensor-Clouds can be utilized for wellbeing checking by utilizing various essentially accessible and frequently wearable sensors like accelerometer sensors, vicinity and temperature sensors et cetera to gather patient's wellbeing related information for following rest movement design body temperature and other respiratory conditions. These wearable sensor gadgets ought to have support of Bluetooth's wireless interface, Ultra wideband et cetera interface for spilling of information and are connected wirelessly to any advanced mobile phone through this interface. These advanced mobile phone gadgets envision performing like a passage between the remote server and sensor through the web. To change over this system into administrations based structure, web administrations based interfaces are utilized by PDA gadget to join to the server. The system model more likely than not made to be equipped for being hearty, portable and adaptable. Vigorous in the sense implies that it must recoup itself from conditions, which may need network worries because of energy disappointment or portal cutoff to patient's wearable gadgets. Versatile in the sense implies that it should be equipped for following signs into heterogeneous situations; it must catch the signs regardless of whether the patient went outside or still dwelled into the clinic. It must be versatile so it could be sent easily for a few clients simultaneously without influencing the execution measurements. ecological applications, it is conceivable to recognize the seismic tremor and spring of gushing lava blast before its emission by persistently observing them using various diverse sensors like strain, light, picture, sound, speeding up and indicator sensors. Through the Sensor-cloud foundation, the sensor occurrences involved in ecological observing can be utilized as a part of parallel with a few other sensor occasions, for instance, by the human services division to avoid any future loss or with edit gathering application administrations to sidestep the harm caused by awful climate conditions.

Sensor-mists can be utilized for telematics, fated to send the long separation transmission of the modernized or data to a system in continuum. It encourages the smooth correspondence amongst system and gadgets without any intercession. Google wellbeing is a centralization administration of Google that gives individual wellbeing data and fills in as cloud wellbeing data stockpiles. Google clients are permitted to watch their wellbeing records by signing into their records at teamed up cloud wellbeing specialist organizations into the Google wellbeing system. In any case, in a current declaration Google has reported the end of this wellbeing administration. Microsoft Health Vault is produced by Microsoft to store and maintain wellbeing and wellness related data. Wellbeing Vault causes clients to store, gather and offer their wellbeing significant data and its information can be procured from a few drug stores, cloud suppliers, wellness representatives, wellbeing research centers, types of gear and from the clients itself. Sensor-cloud can be utilized as a part of the field of farming to watch the product fields keeping in mind the end goal to upkeep it. For this, a field server has been created that contains a camera sensor, air sensor, temperature sensor, CO2 focus sensor, soil dampness and temperature sensor. These sensors always transfer the field information through the Wi-Fi get to point to the field proprietor to track the soundness of the products, which can be utilized for gathering itself. A sensor lattice is created for information gathering from different GPS stations to process, dissect, direct and picture the information. This GPS information would then be transferred onto the cloud for handy checking, before-time cautioning and basic leadership ability for basic circumstances like the volcanic ejections, seismic tremors, tidal waves and violent winds to the clients all around the globe.

Sensor-cloud can be utilized to offer capable, stable, harmony and reasonable following system. Prior available innovations like GPS route can track the status and current area of vehicle. The life expectancy prolongation of these wireless sensor mists can be achieved by coordinating distributed clustering instrument with these applications.

III. CONCLUSION

As rising up out of research labs, distributed wireless detecting systems unknots up a completely new path for researchers and designers to watch out for natural wonders and react to them. In any case, there are still loads of obstacles should have been overcome, among which essentially control decrease in correspondence joins is the significant subject of stress. Significant endeavours have been contributed towards bringing down the power utilization by enhancing sensor systems, including selectable power states, working at low voltages, fine grained control of equipment and effective use of wireless communicate medium. One most ideal system is by receiving distributed clustering components to amass the wireless sensor nodes in to clusters successfully. In this paper, conceivable mix of distributed clustering instrument with the real world applications has been depicted imaginatively. By and by, these reconciliation systems can incredibly delay the lifetime of the sensor nodes when utilized as a part of remote and basic applications.

IV. REFERENCES

- [1]. Pedro A. Forero, Alfonso Cano, Georgios B.Giannakis, (2011), Distributed clustering using wireless sensor networks, IEEE Journal of Selected Topics in Signal Processing, Volume 5, Pages 707-724.
- [2]. O.Younis, S.Fahmy, (2004), HEED: A hybrid energy-efficient distributed clustering approach for ad-hoc sensor networks, IEEE Transactions on Mobile Computing, Volume 3, Number 4, Pages 366-379.
- [3]. I.Akyildiz, W.Su, Y.Sankarasubramaniam, E.Cayirci, (2002), A Survey on sensor networks, IEEE Communications Magazine, Pages 102-114.
- [4]. S.R.Boselin Prabhu, S.Sophia, (2011), A survey of adaptive distributed clustering algorithms for wireless sensor networks, International Journal

- of Computer Science and Engineering Survey, Volume 2, Number 4, Pages 165-176.
- [5]. W.B.Heinzelman, A.P.Chandrakasan, H.Balakrishnan, (2002), An application specific protocol architecture for wireless microsensor networks, IEEE Transactions on Wireless Communication Volume 1, Number 4, Pages 660-670.
- [6]. P.Ding, J.Holliday, A.Celik, (2005), Distributed energy efficient hierarchical clustering for wireless sensor networks, Proceedings of the IEEE International Conference on Distributed Computing in Sensor Systems (DCOSS'05), Marina Del Rey, CA.
- [7]. M.Yu, J.H.Li, R.Levy, (2006), Mobility resistant clustering in multihop wireless networks, Journal of Networks, Volume 1, Number 1, Pages 12-19.
- [8]. S.Bandyopadhay, E.Coyle, (2003), An energy-efficient hierarchical clustering algorithm for wireless sensor networks, Proceedings of the 22nd Annual Joint Conference of the IEEE Computer and Communications Societies (INFOCOM 2003), San Francisco, California.
- [9]. Edoardo Biagioni, Kent Bridges, (2002), The application of remote sensor technology to assist the recovery of rare and endangered species, Special Issue on Distributed Sensor Networks for the International Journal of High Performance Computing Applications, Volume 16, Number 3.
- [10]. Edoardo Biagioni, Galen Sasaki, (2003), Wireless sensor placement for reliable and efficient data collection, Proceedings of the Hawaiii International Conference on Systems Sciences.
- [11]. D.Braginsky and D.Estrin, (2002), Rumor routing algorithm for sensor networks, WSNA.
- [12]. A.Cerpa, J.Elson, D.Estrin, L.Girod, M. Hamilton, J. Zhao, (2001), Habitat monitoring: application driver for wireless communications technology, Proceedings of the ACM SIGCOMM Workshop on Data

- Communications in Latin America and the Caribbean.
- [13]. S.J.Park, R.Sivakumar, (2010), Congestion-aware topology controls for wireless multi-hop networks, Ad Hoc Networks, Volume 8, Number 3, Pages 295-312.
- [14]. V.Rajaravivarma, Y.Yang, T.Yang, (2003), An overview of wireless sensor network and applications, Proceedings of 35th South Eastern Symposium on System Theory, Pages 432-436.
- [15]. R.Verdone, (2008), Wireless sensor networks, Proceedings of the 5th European Conference, Italy.
- [16]. P.J.Marron, D.Minder, E.W.Consortium, (2006), Embedded Research Roadmap, Information Society Technologies, Germany.
- [17]. D.Dardari, A.Conti, C.Buratti, R.Verdone, (2007), Mathematical evaluation of environmental monitoring estimation error through energy-efficient wireless sensor networks, IEEE Transactions on Mobile Computing, Volume 6, Pages 790-803.
- [18]. H.Behroozi, F.Alajaji, T.Linder, (2008), Mathematical evaluation of environmental monitoring estimation error through energy-efficient wireless sensor networks, Proceedings of ISIT, Canada.
- [19]. J.Hao, J.Brady, B.Guenther, J.Burchett, M.Shankar, S.Feller, (2006), Human tracking with wireless distributed pyroelectric sensors, IEEE Sensors Journal.
- [20]. D.S.Lee, Y.D.Lee, W.Y.Chung, R.Myllyla, (2006), Vital sign monitoring system with life emergency event detection using wireless sensor network, Proceedings of IEEE Conference on Sensors, Korea.